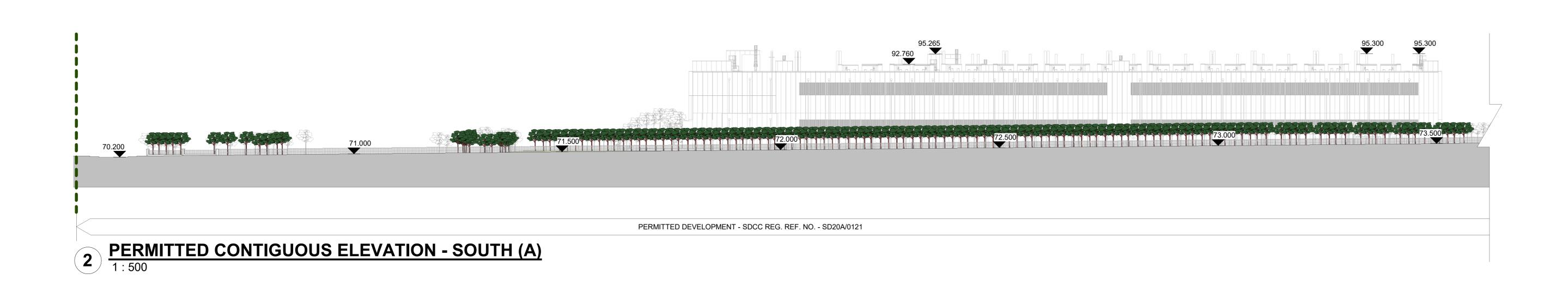
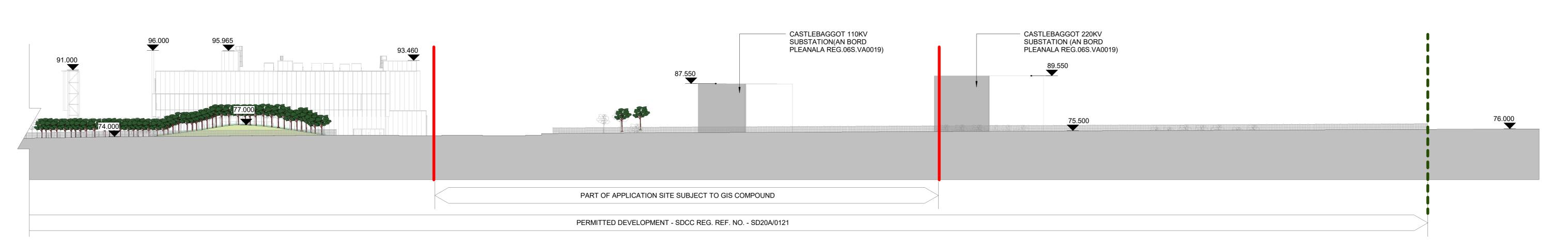


## 1 PERMITTED CONTIGUOUS ELEVATION - SOUTH (OVERALL) 1: 1000





3 PERMITTED CONTIGUOUS ELEVATION - SOUTH (B)
1:500



<u>ARCHITECT</u> Henry J Lyons

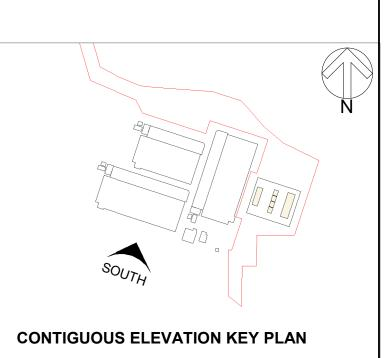
STRUCTURAL ENGINEER **Clifton Scannell Emerson** 

**HV Main Contractor** 



<u>LEDGEND</u>

BOUNDARY OF PERMITTED
DEVELOPMENT - SDCC REG. REF. NO. SD20A/0121 OUTLINE OF THE SITE OF THIS APPLICATION



<u>PROJECT</u> Clutterland 110 kV GIS

Substation | Rev | Drn | Ckd | Description | Date ISSUED FOR 04/11/2020

CONFIDENTIAL INFORMATION: This drawing/document and all design, details, inventions or developments covered or derived thereby are confidential and the exclusive property of the owner (or its affiliates), which reserve all rights in the is drawing/document. Copying, reproduction, duplication, or distribution to a third party, in whole or in part, is forbidden unless expressly

PLANNING

authorised in writing

STATUS: PLANNING Checked by Date Drawn by

Scale (@ A0) Project number As indicated

Drawing Title Permitted - South Contiguous

Elevations Drawing Number

(Project Code-Originator-Volume-Level-Type-Role-Sheet no.) Revision CLDHV-HJL-00-XX-DR-A-4100